EKOLOGIA POLSKA		PEDGAL COOP		
(Ekol. pol.)	34	1	3-29	1986
	Stand De	San British		171.9.15.CL-

Ewa SYMONIDES

Department of Phytosociology and Plant Ecology, Institute of Botany, Warsaw University, Al. Ujazdowskie 4, 00-478 Warsaw, Poland

SEED BANK IN OLD-FIELD SUCCESSIONAL ECOSYSTEMS

ABSTRACT: The size, species composition and spatial structure of the seed bank in the soil were studied in four uneven-aged old fields, in early Peucedano-Pinetum forest succession phases. In the seed bank of the successional ecosystem series the following phenomena have been found: (1) decrease in the number of seed and species, (2) increased seasonal stability of the numbers and species composition of seeds, (3) presence of all the species occurring in the phytocoenosis, and a similar list of dominants, (4) similar type of seed distribution in the soil. A significant influence has also been found of the vegetation structure on the seed rain to seed bank ratio, as well as a low germination percentage of seeds accumulated in the surface soil layer.

KEY WORDS: Size of seed bank, composition of seed bank, seed rain, old-field succession, spatial structure of seed bank.

1. INTRODUCTION

Studies carried out so far indicate that the number of seeds accumulated in the surface soil layer to some extent characterizes the type of ecosystem; the lower the proportion of therophytes in the vegetation composition, the lower the number of seeds. In agrocoenoses in which annuals are dominant the bank contains 38 up to 70 thousand seeds per 1 m² soil (B r e n c h l e y and W a r i n g t o n 1930, 1945), while in psammophilous sods there are from 38 to 48 thousand seeds per the same unit surface area (S y m o n i d e s 1979), in multispecific meadows with *Geranium pratense* L. about 17 thousand (R a b o t n o v 1956), in birch brushwoods about 14 thousand (K. a r p o v 1969), in stable forest ecosystems of various types – at the most several thousand per 1 m² soil (Z a r z y c k i 1964, P e t r o v 1977, F a-l i ń s k a 1981, P i r o ż n i k o w 1983).

As indicated by some data, in stable ecological systems the seed bank size can be almost constant (Thompson and Grime 1979); it is subject to great

Ewa Symonides

variation in locally devastated areas, as well as in the course of ecosystem succession (Lippert and Hopkins 1950, Numata et al. 1964, Livingstone and Allessio 1968). Whatever the ecosystem type, the species composition of the seed in the soil is richer than the specific composition of the vegetation that covers it: several times in pioneer ecosystems and only slightly in stabilized forest ecosystems. But whereas at the early successional stages all the species of the phytocoenose are represented in the seed bank, at the final one – there only occurs a certain percentage of species (R y s in and R y s in a 1965, K a r p o v 1969, S y m o n i d e s 1978, P i r o \dot{z} n i k o w 1983).

The above-quoted data permit hypotheses to be formulated concerning the directional changes in numbers and specific composition of the seed bank in the ecosystem succession process. For a series leading on to a forest community, as a climax, the following direction of changes can be hypothetically assumed: (1) a fall in the total number of seeds in the bank, (2) a decrease in the total number of species represented by seeds in the soil, (3) a decrease in the number of phytocoenose-present species in the floristic composition of the seed bank, and (4) an increased seasonal stability of the number and specific composition of seeds in the bank.

The main purpose of the studies presented in this paper was to verify the above hypotheses with regard to the early regenerative succession phases of a pine forest, Peucedano-Pinetum Mat. (1962) 1973. Apart from this, it has been tried to answer the question: if and to what extent the seed bank structure and dynamics are correlated with the plant community structure and dynamics in the course of ecosystem succession.

The present study is part of comprehensive research into the course of a spontaneous, secondary succession in old fields. Two earlier publications have been devoted to changes in the floristic composition and species diversity of phytocoenoses, and to changes in the state, species structure and spatial structure of the phytomass over four successive regeneration phases of a forest community (S y m o n i d e s 1985, S y m o n i d e s and B o r o w i e c k a 1985).

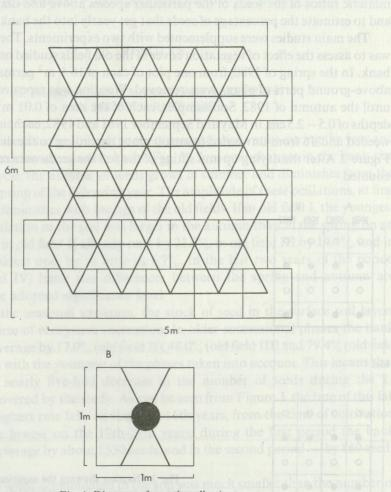
The studies were carried out in the years 1980 - 1982 in four old fields, at the southwestern edge of the Białowieża Primaeval Forest, within the historical, 16th-century boundaries of the latter. The fields selected for the studies were located in a Peucedano-Pinetum forest habitat. In 1980, they were 6, 10, 16 and 26 years old. They represent – respectively – 3rd, 4th, 5th and 6th succession phases of the eight succession phases distinguished by F a l i ń s k i (1980) in a whole series lasting about 70 years. A synthetic description of the vegetation and soils of the particular fields can be found in the first paper of the series presented (S y m o n i d e s 1985).

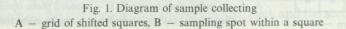
2. METHODS

The numbers, species composition and distribution of the seeds in the soil of the old fields studied were estimated in 1980 and 1981, twice in each year: in spring (May), and in autumn (September). On account of the phenology of germination and dispersal of

the seeds of most species, it could be assumed that at the first date the seasonal minimum, and at the second - the seasonal maximum seed numbers in the bank would occur.

Soil samples were collected in a grid of 30 shifted squares, 1 m in side-length each (Fig. 1). The centre of a square was at the same time the centre of a circle 0.01 m² in area, within which two-centimetre layers of previously moistened soil were cut out, at depths from 0.5 cm down to 14.5 cm. Air-dry soil was put through sieves of different mesh size. Undamaged seeds were identified and counted in each sample separately; damaged seeds were counted jointly in 30 samples. In the identification of the seeds the seed collection of the Botanical Garden of the University of Warsaw was used, as well as botanical guides and atlases Bertsch (1941), Beijerinck (1947), Brouwer and Stählin (1955), Martin and Barkley (1961).





Ewa Symonides

Then the average number was calculated of seeds per unit soil area, and the percentages of the particular species in the bank as a whole. The horizontal spatial structure type of the seed bank was determined on the basis of isarithmic charts prepared by the mathematical interpolation method (K o c i m o w s k i and K w i a t e k 1976). To describe the vertical bank distribution percentage of all the seeds occurred in the successive, two-centimetre soil layers was determined.

The species composition of the phytocoenoses in the consecutive succession phases, the population size of each species and the number of fruiting individuals were assessed each year in permanent plots, each of the size of $2 \text{ m} \times 32 \text{ m}$. Subsequently, outside the plots, for each species the individual diaspore production was assessed, on the basis of which the size was estimated of the seed rain falling during a year onto 1 m^2 of soil. These data made it possible to compare: (1) the floristic composition of the phytocoenosis and the seed bank, (2) the size of seed rain and seed bank, and (3) the numeric ratios of the seeds of the particular species above and under the soil surface, and to estimate the percentage of seeds that get yearly into the bank from the seed rain.

The main studies were supplemented with two experiments. The aim of one of them was to assess the effect of vegetation cover of the old fields studied on the size of the seed bank. In the spring of 1980, from one plot of each of 16 1 m² permanent plot pairs the above-ground parts of plants were removed. Weeding was repeated 2-3 times a year until the autumn of 1982. Soil samples, each of the area of 0.01 m², were collected at depths of 0.5-2.5 cm, in May and September 1981 and 1982, each time 16 samples from weeded and 16 from unweeded (control) plots, according to the diagram presented in Figure 2. After the drying up and sifting of the soil the seeds were removed from it and counted.

1	4	and	В
1981	1982	1981	1982
0	0	0	0
•		•	•
0	0	0	0
•	•	•	
	1018		11-1-1-1-1-1-1-1-1-1-1-1-1-1-1-1-1-1-1-1

16mi




Fig. 2. Diagram showing the experimental plots
– unweeded plots (control), B – weeded plots; open circles – samples collected in May, solid circles – samples collected in September

The objective of the other experiment was to estimate the germinating capability of the bank seeds, and to determine the effect of the depth of deposition of the seeds on their germination. In May and September 1980, from each old field 6 additional, random soil samples were collected, each of a unit area of 0.1 m^2 , only from the depths of 0.5 - 2.5 cm. The soil of each sample was mixed thoroughly and then divided into two equal parts and transferred to trays of the size of 19.5 cm by 25.6 cm. Into one tray of each pair a half-centimetre layer of pure sand was additionally poured, and into the other one a two and a half-centimetre layer of pure sand. All the trays were placed in a cool green-house for 8 weeks, throughout which a constant soil moisture was maintained. Every 4-5 days the seedlings that emerged were counted and identified by means of H ä f l i g e r and B r u n - H o o l's (1971) atlas.

All the results have been calculated per 1 m² of soil, and in the determination of the significance of differences the 5% odds level was adopted. The old fields under study – from the youngest to the oldest – have been designated in the paper with the numbers I, II, III and IV.

3. RESULTS

3.1. SEASONAL AND MANY-YEARS' VARIATION IN THE SEED BANK SIZE

The number of seeds in the soils of the ecosystems studied varies during the year and between the consecutive succession phases (Fig. 3). Seasonal changes in the bank size follow a regular cycle: the number of seeds grows in summer and diminishes from the autumn until the spring of the following year. The amplitude of these ocillations, at first very wide, clearly diminishes with the age of the old fields. If in old field I, the youngest one, the seed population in the soil was larger in the autumn than in the spring on an average by 37.8%, in old field II already only by 21.8%, in old field III by 14.4%, and in old field IV, the oldest one, by as little as 6.7%. In the last two years of the period analysed (old field IV) bank size differences between the spring and autumn are insignificant at the adopted significance level.

Regardless of the seasonal variation, the stock of seed in the surface soil layers shrinks in the course of ecosystem succession. In older successional phases the bank was lower on an average by 17.0% (old field II), 48.0% (old field III) and 79.4% (old field IV) in comparison with the youngest of the phases taken into account. This means that there occurred a nearly five-fold decrease in the number of seeds during the 21 succession years covered by the study. As can be seen from Figure 3, the rate of this fall is not even. The highest rate falls on the 11th-16th years, from the time of cultivation cessation, and the lowest on the 17th-27th years; during the first period the bank diminishes on an average by about 1530 seeds, and in the second period — by 869 seeds per 1 m² of soil.

The number of seeds accumulated in the soil was much smaller than the number of seeds falling down on the soil throughout the period analysed, and the seed rain to seed

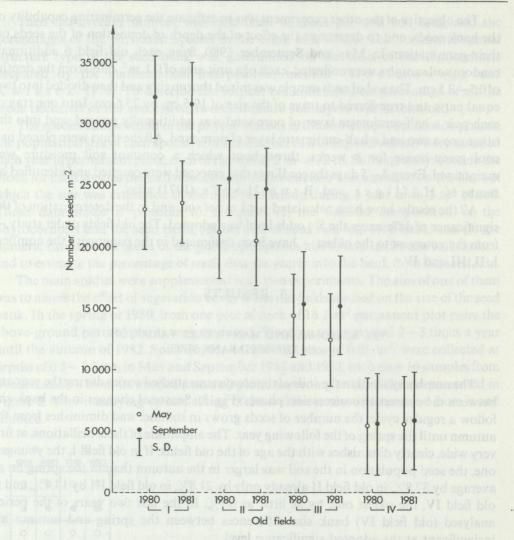


Fig. 3. Variation of the seed bank size during the year and in the course of succession

Old field	Seed rain (per m ²)	Seed bank (per m ²)	Seed rain : seed bank (%)	Seed rain addition to the bank (%)
I	103728.5 ± 9720	27673.3 ± 5079	3.75 ± 1.2	8.47 ± 0.59
II	123210.0 ± 10107	22977.5 ± 2648	5.36 ± 2.1	3.66 ± 0.08
III	119688.0 ± 10878	14390.0 ± 1397	8.30 ± 2.9	1.62 ± 1.13
IV	70102.5 ± 5212	5700.8 ± 216	12.30 ± 3.7	0.57 ± 0.07

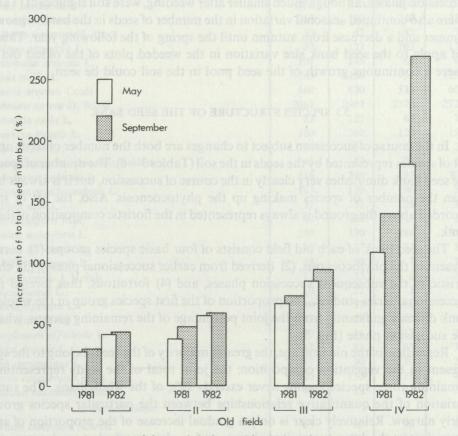
Table 1. Comparison of the seed rain and the seed bank in the soil (two-years' m	mean values)	
--	--------------	--

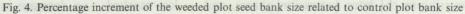
bank ratio increases in the course of succession several-fold (Table 1). This is the result primarily of the ever-decreasing percentage of seed penetrating deep down the soil profile from the surface. For the size of seed rain for many years varies over a relatively narrow range (old fields I, II and III), clearly decreasing, and not growing, in the last phase (Table 1).

While the number of seeds in the soil differs significantly between the particular old fields, the proportion of damaged seeds is similar, always very low, not exceeding 1.4% of the entire bank. For this reason damaged seeds were not taken into account in the summaries of results concerning the seed bank.

3.2. EFFECT OF THE PLANT COVER ON THE SIZE OF THE SEED BANK

The results from the experiment aimed at establishing the effect of the plant cover of the old fields studied on the number of seeds penetrating into the soil have confirmed the supposition that there is no close relationship between the seed rain and seed bank. The removal of the above-ground parts of plants from the experimental plots resulted already in the following year in a growth in the seed bank size in comparison with the seed bank in the control plot soil, evident in all the old fields. At the end of the 2-year weeding differences between the weeded and the unweeded plots appeared to have increased (Fig. 4).





Ewa Symonides

Uncovering the soil surface appeared to have had a variable effect on the seed input into the soil of the old fields compared. The effect of weeding depended on the old field age, the older the field, the greater the effect, being finally over six times as great in old field IV as in old field I (Fig. 4).

	Seeds · m ⁻²							
Old field		981	1982					
o tévo	April	September	April	September				
Ι	31950.0 ± 2629	42687.5 ± 2347	32462.5 ± 3669	44569.0 ± 1704				
II	28156.0 ± 3102	37362.5 ± 1547	29568.7 ± 1961	38018.7 ± 3049				
III	21200.0 ± 3509	27956.3 ± 4599	24012.5 ± 2985	28568.7 ± 4539				
IV	11775.0 ± 1384	14212.5 ± 1142	15762.5 ± 1665	21643.7 ± 2566				

Seed bank size differences between the old fields representing consecutive succession phases, although much smaller after weeding, were still significant (Table 2). There also continued seasonal variation in the number of seeds in the bank: a growth in summer and a decrease from autumn until the spring of the following year. This does not apply to the seed bank size variation in the weeded plots of the oldest old field, where a continuous growth of the seed pool in the soil could be seen.

3.3 SPECIES STRUCTURE OF THE SEED BANK

In the course of succession subject to changes are both the number of seeds and the list of species represented by the seeds in the soil (Tables 3-6). The number of species in the seed bank diminishes very clearly in the course of succession, but it is always higher than the number of species making up the phytocoenosis. Also, the set of species recorded above the ground is always represented in the floristic composition of the seed bank.

The seed bank of each old field consists of four basic species groups: (1) currently present in the phytocoenosis, (2) derived from earlier successional phases, (3) characteristic of the subsequent succession phases, and (4) fortuitous, thus foreign to the successional series studied. The proportion of the first species group in the whole seed bank differs significantly from the joint percentage of the remaining groups, whatever the succession phase (Fig. 5).

Regardless of the old field age, the greater majority of the seeds belong to the species present in the vegetation composition; the joint total of the seeds representing the remaining three species groups never exceeds 22% of the whole bank. The range of variation of the quantitative relationships between the particular species groups is fairly narrow. Relatively clear is only a gradual increase of the proportion of species occurring in the later succession phases, and - less marked - a decrease in the

Seed bank in old-field successional ecosystems

	195	Seeds · m ⁻²				
Species	19	80	1981			
30	Apr.	Sept.	Apr.	Sep		
1	2	3	4	5		
A. Present in phytocoenosis:	1893	2520	in Linhon	O'BROOM		
Corynephorus canescens Beauv.	6227	7956	5890	946		
	4550	6487	4940	686		
Hieracium pilosella L.	2417	3050	1803	234		
Helichrysum arenarium Moench			1330	175		
Festuca rubra L.	1056	1927		173		
Agrostis tenuis Sibin.	453	1226	490			
Hypericum perforatum L.	377	473	453	51		
Jasione montana L.	587	1040	637	81		
Artemisia vuigaris L.	320	483	263	35		
Achillea millejolium L.	197	260	160	22		
Centaurea rhenana Bor.	160	207	130	8		
Rumex acetosella L.	253	320	200	19		
Scleranthus perennis L.	217	290	240	32		
Juniperus communis L. (juv.)	30	47	47	7		
Solidago virgaurea L.	87	127	103	13		
Convolvulus arvensis L.	107	146	63	8		
Holcus mollis L.	883	1250	757	123		
Knautia arvensis Coult.	660	820	536	60.		
Euphrasia stricta D. Wolff.	2087	2987	2370	272		
Euphorbia esula L.	83	123	63	71		
Oenothera biennis L.	180	260	120	15		
Viola tricolor L	30	50	16	2		
Chamaecytisus ratisbonensis Rothm.	43 .	57	24	10		
Hypochoeris radicata L.	116	240	97	30		
Cerastium semidecandrum L.	163	120	196	5'		
Erigeron acer L.	37	57	26	31		
Linaria vulgaris Mill.	40	50	47	10		
Agrostis stolonifera L	250	330	286	36.		
Anchusa officinalis L.	13	27	37	1.		
Anthyllis vulneraria L.	13	30	7	3'		
Logf ia arvensis J. Holub	17	33	6	2		
Lupinus luteus L.	10	27	3			
Medicago falegta I	30	37	16	1		
Silene otites Wibel	33	57	40	3.		
Cynoglossum officinale L.	30	46	13	24		
Thlaspi arvense L.	143	87	83	31		
Lotus corniculatus L.	37	30	30	2		
Conyza canadensis Crong.	120	150	123	4		
Teresdalea nudicaulis P Br	40	33	27	20		
STREET S	40	55	is not the	PN 2		
B. Additional:		apirida	maligno	YORY A		
Trifolium campestre Schreb.	63	90	36	60		
Scleranthus annuus L.	140	126	116	91		

Table 3. Species represented in the seed bank and their contribution to it (old field I)

Table 3 continued

or the older she fields the 1 costs also a	2	3	4	5
Viola arvensis Murr.	30	37	27	20
Sinapis arvensis L.	37	53	33	27
Arabidopsis thaliana Heynh.	77	74	74	56
Anthemis arvensis L.	97	103	63	113
Stachys annua L.	40	43	36	33
Galeopsis ladanum L.	93	107	103	50
Veronica dillenii Cr.	116	104	123	57
V. verna L.	143	140	97	63
Myosotis micrantha Pall.	30	43	23	24
Arnoseris minima Schweig.	43	33	33	13
Fagopyrum sagitatum Gilib.	63	53	64	30
Digitaria ischaemum Muehlenb.	130	137	130	87
Spergula arvensis L.	120	123	120	80
Gypsophila muralis L.	70	83	70	56
Poa compressa L.	43	36	43	33
Raphanus raphanistrum L.	37	43	37	27
Silene alba E. H. L. Krause	33	13	20	3
Capsella bursa-pastoris Med.	Section and the section of the secti	30	36	6
Betula verrucosa Ehrh.	56	153	57	187
Populus tremula L.	61	50	13	70
Pinus sylvestris L.	157	153	197	183

proportion of the species making up the plant community of the old fields studied (Fig. 5).

The number of species, the seeds of which represent over 5% of the seed bank is not high, varying between two and six in the different succession phases. However, the group of dominants distinguished on the basis of this criterion includes from 44.0 to 72.6% of the whole seed pool in the soil (Fig. 6). The absolute dominant in the seed bank is either *Corynephorus canescens* (in old fields I and III), or *Hieracium pilosella* (in old fields II and IV). Only four other species complete the list of dominants, with *Spergula morisonii* occurring only in old field III. It must be emphasized that four of the six dominant species of the seed bank occurred in the composition of the phytocoenoses throughout the succession period analysed (Tables 3-6, Fig. 6).

Scarce, relatively, is the number of subdominants distinguished on the basis of a 3 - 5% proportion in the whole seed bank. It varies between one (old fields I and II) and 7 (old field IV). The list of subdominants contains a total of only 12 species. Six of the species: *Festuca rubra, Agrostis tenuis, Jasione montana, Calluna vulgaris, Thymus serpyllum* and *Gypsophila fastigiata* remain subdominant in at least two of the four old fields studied.

Most numerous group throughout the succession period is the species representing a very small proportion of the seeds in the bank. By contrast to the groups of dominants and subdominants, the floristic composition of this group is subject to significant changes during the succession. A numerous weed group retreats from the seed bank to

THE SHE WAS IN OF A SHERING THE SHE SHE	Libron II ni bosh	Seeds	$s \cdot m^{-2}$	en
Species	19	980	1981	
	Apr.	Sept.	Apr.	Sept.
A. Present in phytocoenosis:	Ares	Sent	1.00	1 Sum
Corynephorus canescens Beauv.	4130	4634	2683	3583
Hieracium pilosella L.	5817	6213	4157	4580
Helichrysum arenarium Moench	1893	2620	2223	2680
Festuca rubra L.	1187	2093	1897	2254
Agrostis tenuis Sibth.	473	596	560	683
Hypericum perforatum L.	423	456	473	316
Jasione montana L.	483	750	563	1117
Artemisia vulgaris L.	250	307	283	350
Achillea millefolium L.	220	250	193	273
Centaurea rhenana Bor.	123	83	140	63
Rumex acetosella L.	273	263	217	257
Scleranthus perennis L.	197	317	250	296
Juniperus communis L.	80	130	140	120
Solidago virgaurea L.	150	317	117	340
Convolvulus arvensis L.	170	130	157	67
Holcus mollis L.	703	927	820	1023
Knautia arvensis Coult.	253	220	197	157
Euphrasia stricta D. Wolff	1877	2420	1827	2703
Euphorbia esula L.	57	50	36	47
Oenothera biennis L.	126	63	90	130
Viola tricolor L.	47	24	36	47
Chamaecytisus ratisbonensis Rothm.	47	7	20	1 States and States
Hypochoeris radicata L.	160	293	170	6
Cerastium semidecandrum L.	270	130	and the second sec	317
Erigeron acer L.	50		357	A STATEMENT
		156	120	170
Thymus serpyllum L.	203	373	316	423
Carlina vulgaris L.	117	140	150	130
Calluna vulgaris Hull.	220	156	170	200
Teesdalea nudicaulis R. Br. B. Additional:	63	36	53	50
	27	24	20	
Linaria vulgaris Mill.	27	24	30	27
Agrostis stolonifera L.	113	70	83	100
Thlaspi arvense L.	94	53	104	96
Scleranthus annuus L.	120	70	74	90
Sinapis arvensis L.	33	10	30	37
Anthemis arvensis L.	103	37	57	54
Raphanus raphanistrum L.	434	24	190	147
Gypsophila fastigiata L.	126	407	250	356
Peucedanum oreoselinum Moench	164	206	247	284
Ounum verum L.	84	104	160	190
Betula verrucosa Ehrh.	77	70	160	250
Populus tremula L.	37	56	124	226
Salix aurita L.	16	37	97	150
S. rosmarinifolia L.	30	44	86	183

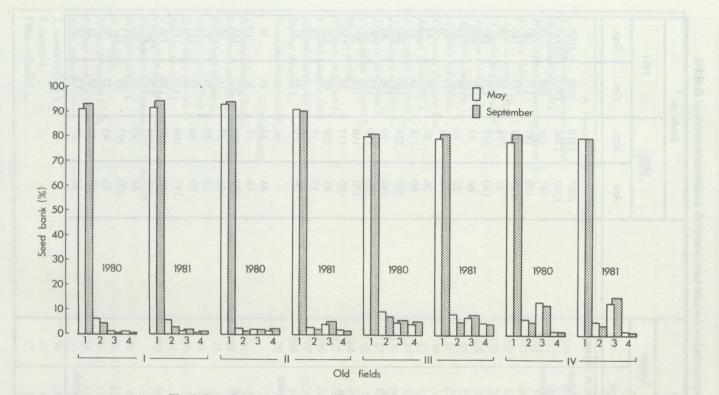
Table 4. Species represented in the seed bank and their contribution to it (old field II)

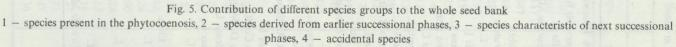
		Seeds · m ⁻²					
Species	19	980	19	081			
	Apr.	Sept.	Apr.	Sept			
A. Present in phytocoenosis:			- All and a second				
Corynephorus canescens Beauv.	3670	4360	2750	3326			
Hieracium pilosella L.	2717	3696	1520	1110			
Helichrysum arenarium Moench	1083	147	920	1027			
Festuca rubra L.	517	887	490	950			
Agrostis tenuis Sibth.	297	.484	370	520			
Hypericum perforatum L.	150	287	107	264			
Jasione montana L.	220	297	173	316			
Artemisia vulgaris L.	84	157	120	97			
Achillea millefolium L.	80	250	120	193			
Centaurea rhenana Bor.	40	64	24	44			
Rumex acetosella L.	83	153	116	187			
Scleranthus perennis L.	247	330	293	357			
Juniperus communis L.	150	190	170	220			
Solidago virgaurea L.	87	120	83	103			
Convolvulus arvensis L.	16	70	30	57			
Holcus mollis L.	364	416	320	380			
T1 11 T	523	707	540	823			
Thymus serpyttum L. Calluna vulgaris Hull.	340	317	453	373			
Spergula morisonii Boreau	707	149	917	1686			
Holcus lanatus L.	250	344	273	376			
Teesdalea nudicaulis R. Br.	70	30	37	16			
		50	51	10			
B. Additional:	flevent success	on obas					
	107	90	80	57			
Euphrasia stricta D. Wolff.	1056	893	823	650			
Denothera biennis L.	43	30	36	33			
Agrostis stolonifera L.	36	27	23	26			
Scleranthus annuus L.	80	57	60	33			
Sinapis arvensis L.	67	73	37	24			
Gypsophila fastigiata L.	460	566	506	626			
Chamaecytisus ruthenicus A. Kláskova	3	24	20	34			
Falium mollugo L.	70	90	64	116			
<i>G. verum</i> L.	140	223	170	270			
Betula verrucosa Ehrh.	110	113	123	170			
Populus tremula L.	156	216	196	293			
Salix aurita L.	37	57	53	107			
5. rosmarinifolia L.	150	123	197	136			
S. caprea L.	40	47	34	90			
Pinus sylvestris L.	17	36	33	40			

Table 5. Species represented in the seed bank and their contribution to it (old field III)

		Seeds	m^{-2}	
Species	19	980	19	81
	Apr.	Sept.	Apr.	Sept
A. Present in phytocoenosis:				
Corynephorus canescens Beauv.	1097	1610	1330	1007
Hieracium pilosella L.	1340	1706	1517	1553
Helichrysum arenarium Moench	247	196	204	273
Festuca rubra L.	150	187	127	140
Agrostis tenuis Sibth.	127	157	97	140
Hypericum perforatum L.	37	74	30	56
Jasione montana L.	140	217	123	193
Artemisia vulgaris L.	64	83	57	1 103
Achillea millefolium L.	23	36	57	27
Centaurea rhenana Bor.	7	16	17	30
Rumex acetosella L.	36	63	24	43
Scleranthus perennis L.	90	116	64	83
Juniperus communis L.	210	223	160	240
Teesdalea nudicaulis R. Br.	150	90	130	64
Thymus serpyllum L.	130	140	123	120
Calluna vulgaris Hull.	170	180	160	207
Spergula morisonii Boreau	106	157	84	120
Holcus lanatus L.	83	120	63	127
Astragalus arenarius L.	17	37	7	24
Nardus stricta L.	36	70	24	97
B. Additional:	0 0 0	-		
Solidago virgaurea L.	43	34	24	36
Knautia arvensis Coult.	16	13	30	10
Euphrasia stricta D. Wolff.	243	196	207	156
Hypochoeris radicata L.	30	27	16	100
Scleranthus annuus L.	37	30	24	27
Galium mollugo L.	80	64	77	123
G. verum L.	117	106	140	117
Betula verrucosa Ehrh.	140	150	130	180
Populus tremula L.	163	194	170	207
Salix aurita L.	44	40	56	30
Sanx aurita L. S. rosmarinifolia L.	120	107	97	117
S. caprea L.	63	43	47	70
Pinus sylvestris L.	20	17	33	24
Vincetoxicum officinale Mnch.	16	23	13	36
vinceloxicum officinale ivinch.	10	23	15	30

Table 6. Species represented in the seed bank and their contribution to it (old field IV)





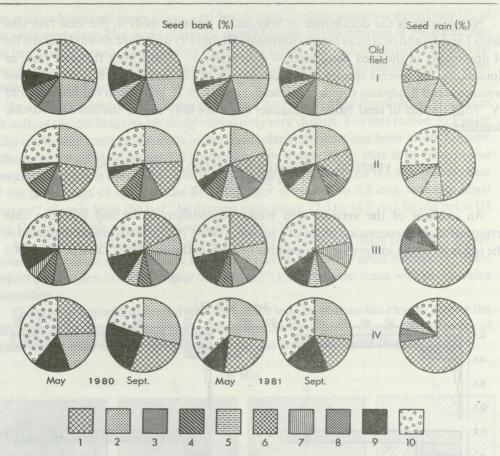


Fig. 6. Species structure of seed bank and seed rain

1 – Corynephorus canescens, 2 – Hieracium pilosella, 3 – Helichrysum arenarium, 4 – Euphrasia stricta, 5 – Festuca rubra, 6 – Scleranthus perennis, 7 – Spergula morisonii, 8 – Holcus lanatus (dominant; contribution > 5%), 9 – subdominants jointly (contribution 3-5%), 10 – other species (contribution < 3%)

be replaced with the seeds of trees, dwarf-shrubs and herbs specific to the late succession phases of the ecosystems studied (Tables 3-6). It must be noted here that the list of species representing a slight percentage of the seed bank is in reality longer by another 4-5 taxa, which could not, however, be identified.

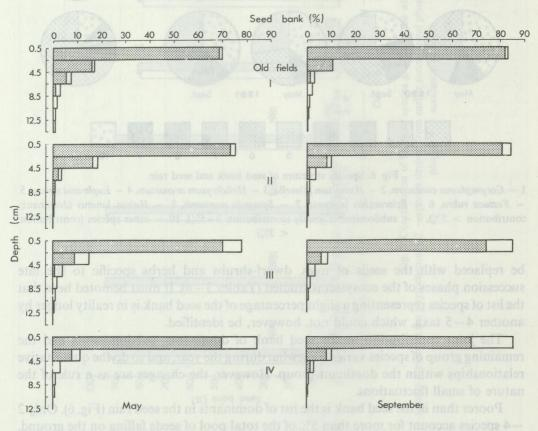
The joint contribution to the seed bank of dominants, subdominants and the remaining group of species varies somewhat during the year, and so do the quantitative relationships within the dominant group. However, the changes are as a rule of the nature of small fluctuations.

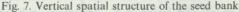
Poorer than in the seed bank is the list of dominants in the seed rain (Fig. 6). Only 2 -4 species account for more than 5% of the total pool of seeds falling on the ground. The absolute dominant in all old fields is *C. canescens*, whose contribution to the number of seeds in the seed rain grows with advancing plant community succession.

Noteworthy is the dominance of *Scleranthus perennis* seeds in the seed rain (old fields I and II) and of *Holcus lanatus* (old fields III and IV) which are absent from the list of dominants in the seed bank, and - conversely - absent from the seed rain, as dominants, are several species that predominate in the seed bank, e.g., *Helichrysum arenarium* and *Euphrasia stricta* in old fields I and II, or *H. pilosella* in old fields III and IV. Thus the list of seed bank dominants does not fully match the list of seed rain dominants.

3.4. VERTICAL AND HORIZONTAL SEED DISTRIBUTION IN THE SOIL

An analysis of the vertical seed bank distribution in the soil indicates that irrespective of the succession phase and season, at least 70% of seeds are accumulated in the top layer of the soil profile. The number of seeds in the next layer, i.e., from 2.5 to 4.5





Worked out on the basis of average values for two years; dark fields – seeds of species present in the phytocoenosis, light fields – seeds of the remaining three species groups (see Fig. 5)

cm, is already several times lower, and below 10.5 cm there occur no more than 1% of the total seed pool. The seeds of species present in the phytocoenoses of the particular old fields occur primarily in the first 2–3 upper layers. Below 8.5 cm there can only be found species absent from the plant community composition, but usually derived from earlier phases of succession (Fig. 7).

In analogous periods of the years 1980 and 1981 the vertical distribution of seeds in the soils of the old fields under study varied only very slightly. For this reason, in Figure 7 the average percentage of seeds in the particular soil layers has been given. Greater differences are seen when seed distribution over longer time, that is in consecutive succession stages, is compared. The regularity that can be noticed is a gradual increase of the percentage of seeds in the first soil layer (from 0.5 to 2.5 cm), and a gradual "retreat" of seeds from the last, the deepest layer (from 12.5 to 14.5 cm). In old fields III and IV not a single undamaged seed could be found.

Also, Figure 7 indicates that the top soil layer in all the old fields contains a higher percentage of seeds in the autumn than in the spring. Relatively great differences in this respect can be seen in the youngest old field (13%), and they decrease with progressing succession.

The type of horizontal spatial structure of the seed bank does not change during the year, nor in the course of ecosystem succession. But subject to changes is the range of values of the seed density in the soils of the old fields compared (Fig. 8).

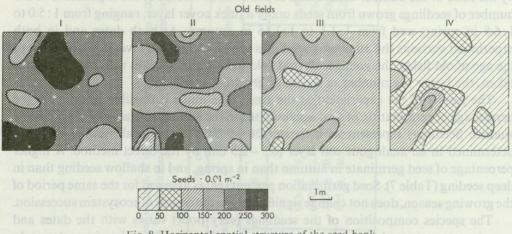


Fig. 8. Horizontal spatial structure of the seed bank Spring, 1980

The interpolation map illustrating the spatial structure of the seed bank in the spring of 1980, as an example, shows that the degree of complexity of the mosaic of "aggregations" and "thinnings" is similar, regardless of the succession phase. Figure 8 also shows that the value of seed density in aggregations and thinnings, and the size of the area of the zones with a specified number of seeds change very clearly during the succession. It is for this reason that in old field I in the most thinned zones, jointly

comprising an area of about 4 m^2 , the density of seeds ranges from 150 to 200 per 0.01 m² of soil, while in old field IV the range of these values is characteristic of the highest density, found only in one, small aggregation (Fig. 8).

Spatial structure changes in the seed bank during the year are of a nature similar to that observed in the course of succession. Regardless of the age of an old field, they consist only in an increase in density (in both the aggregation zones and thinning zones) during the summer, and a decrease in density in the period from the autumn to the spring of the following year. The degree of contrast between the zone of aggregations and the zone of thinnings, as well as their spatial relationships remain unchanged.

3.5. EFFECT OF THE DEPTH OF DEPOSITION OF THE SEED IN THE SOIL ON THEIR GERMINATION

The results obtained from the experiment carried out in order to estimate the chance of the seeds to germinate in relationship to their location in the soil are completely unequivocal. Regardless of the age of the old field, from which the seeds have been collected, a larger number of them germinate if they are located immediately below the soil surface (Table 7). The harmful effect of the two and a half-centimetre cover sand layer proved to be much stronger in spring than in autumn. This is indicated by the ratio of the number of seedlings in the control version of the experiment to the number of seedlings grown from seeds under a thick cover layer, ranging from 1:5.0 to 1:6.8 in spring, and from 1:1.1 to 1:1.15 in autumn. At both dates and in both experiment versions the number of seedlings grown showed an inverse relationship to the age of old fields, the younger the old field from which the soil with seeds in it was taken, the larger the number of seedlings grown.

The results of the experiment at the same time make it possible to estimate the percentage of germination of seed accumulated in the surface soil layer of the old fields studied. Seedlings represent as little as 0.28 - 5.20% of the total number of seeds, determined in an analogous soil layer (0.5 - 2.5 cm) by the direct method. A higher percentage of seed germinate in autumn than in spring, and in shallow seeding than in deep seeding (Table 7). Seed germination percentage, as assessed for the same period of the growing season, does not change significantly in the course of ecosystem succession.

The species composition of the seedlings (very poor) varies with the dates and experiment versions; the age of the old fields proved to be almost of no importance. In spring, in the control version there appeared seedlings of *H. pilosella*, representing 90 -95% of the total number of seedlings, and 1-3 seedlings of each of the following: *F. rubra*, *A. tenuis*, *S. perennis*, *J. montana* and *A. millefolium*. In the deep seeding *H. pilosella* seedlings were accompanied only by single *F. rubra* seedlings. In autumn, regardless of the experiment version, only *C. canescens* diaspores (from the soil of old fields III and IV) germinated; however, the proportion of *S. morisonii* seedlings did not exceed 1.3%.

And the second bar is of the formed for a feature formed formed

Table 7. Impact of the depth of seed location in the soil on their germination (100% – seed number in 0.5 - 2.5 – centimetre soil layer counted directly)A – soil with seeds covered with a pure-sand layer of 0.5 cm and B – with of 2.5 cm

	1218 12 12 12 12 10 10 10 10 10 10 10 10 10 10 10 10 10	No. of see	dlings · m ⁻²	The Base	2032802	Per cent of	germination	2
Old field	Ap	April Sep		mber	April		September	
RES.	A	В	A	В	А	В	A	В
I	380.0 ± 28.2	66.6 + 16.3	1076.6 + 34.4	976.6 ± 36.7	2.36	0.41	4.02	3.64
П	300.0 ± 17.9	60.0 ± 12.6	866.6 ± 24.2	763.2 ± 23.4	1.89	0.38	3.99	3.52
III	216.7 ± 15.1	33.3 ± 20.7	540.0 ± 17.9	490.0 ± 21.0	1.92	0.30	4.30	3.95
IV	90.0 ± 10.9	13.3 ± 10.3	260.0 ± 17.9	226.6 ± 24.2	1.92	0.28	5.19	4.53

o with pre- of the state of the

A participation of the partici

21

Seed bank in old-field successional ecosystems

4. DISCUSSION

A decrease in the number of seeds in the bank with the advancing age of the old fields has several times been reported on in the relevant literature, but it has usually been attributed to a decrease in the proportion of therophytes in the vegetation composition (N u m a t a et. al. 1964, L i v i n g s t o n e and A 11 e s s i o 1968, H a r p e r 1977, K o n i a k and E v e r e t t 1982). In the soils of the old fields studied during the present series the numbers of seeds were determined by the same, small group of perennials, particularly C. canescens and H. pilosella, regardless of the age of the fields. The proportion of therophytes was never above 15% of the whole seed bank.

The seed bank decrease in the course of succession of the ecosystems studied did not result from a diminished seed rain quantity either. It suffices to say that compared with the youngest old field – field I, the number of seeds falling down on 1 m^2 of ground surface in old field III is greater by over 15 thousand, but the number of seeds accumulated in 1 m^2 of soil was over 13 thousand lower. The seed rain to seed bank ratio indicates that in the consecutive succession phases a smaller and smaller fraction of the diaspores produced by the plants penetrates down the soil profile.

Relatively little is known about the fate of diaspores that fall down onto the soil surface. It has been known that only a certain percentage of them, diferent in each ecosystem, forms the seed bank (R a b i n o w i t z and R a p p 1980, P e t r o v and B e l a e v a 1981, R a b i n o w i t z 1981). Part of the diaspores is carried by wind or animals out of the ecosystem boundaries. Some of them undergo a fast decomposition or fall a prey to herbivores (R a b o t n o v 1954, 1960, G e b c z y ń-s k a 1976). Finally, a proportion of them can germinate right away on the soil surface, without a resting period (T h o m p s o n and G r i m e 1979).

The disproportion, increasing in the course of succession of the old fields under study, between the seed rain and the seed bank is to a large extent caused by changes in the species structure of the vegetation, and particularly changes in the numerical ratio of the population of flowering plants to that of sporogenous plants. In the phytocoenoses of the consecutive succession phases there occurs a significant increase in the proportion of mosses, especially of *Polytrichum piliferum* Schreb., and to a lesser extent also of lichens, particularly those of the genus *Cladonia* (S y m o n i d e s and B o r o w i e c k a 1985). The joint sporogenous plant cover of the old field surface increased from 15% in the 6th succession year to 85% in the 26th year (S y m o n id e s 1985). Moss and lichen cushions to a considerable degree impede seed access to the soil (S y m o n i d e s 1979). It is not surprising that after the removal of the vegetation cover in the experimental plots it was in old field IV that the highest increase in numbers of the seeds in the bank was found, the growth in other old fields being related to the field age, the younger the field, the lower the growth.

The question could be asked as to why the removal of the above-ground parts of plants did not result in a complete equalization of the seed number in the experimental plots of the particular old fields, at least those in which a similar quantity of seed rain was found (I, II and III). Perhaps the time of the experiment was too short, and seed accumulation in the soil is usually a long-lasting process. An important role is probably played also by the change, in the course of succession. of the soil physical properties on which the percolation of rainfall water, and thereby the penetration of seed from the surface into the soil depend.

Hampered input of seeds into the soil, and their impeded germination on the surface, a large percentage of which is covered with moss and lichen cushions, account for the slower and slower rate of vegetation changes, and lengthening duration of the consecutive succession phases (F a l i ń s k i 1980). They also account, to some extent, for the growth of seasonal stability of the seed bank in the course of succession. In old field IV differences in the number of seeds between spring and autumn were very small, in spite of the strongly marked seasonality of the seed dispersal and diaspore germination of *C. canescens* — the absolute dominant of the seed rain and codominant of the seed bank (S y m o n i d e s 1979). As can be concluded from literature data, a seasonal seed bank stability of this kind is an exceptional phenomenon (cf. N u m at a et al. 1964, T h o m p s o n and G r i m e 1979, P a v o n e and R e a d e r 1982, P i r o ż n i k o w 1983).

Many authors have stressed the fact that the number of seeds accumulated in the surface soil layers depends on the soil utilization, or on the species composition of the natural vegetation (G r i m e 1979, L e g u i z a m o n et al. 1981, F r o u d-W i 11 i a m s et al. 1983). At the same time it has been known that, as in the case of the old fields under study, the size of the seed bank is usually determined only by a few species, not necessarily dominant in the seed rain (R a b i n o w i t z 1981, F r o u d-W i 11 i a m s et al. 1983). The lack, found in the present study, of a close correspondence between the vegetation above the surface of a soil and the seed bank is a rule, regardless of the ecosystem type (O 1 m s t e d and C u r t i s 1947, M a j o r and P y o t t 1966, G r i m e 1979). It is also a regularity that the production of seed in an ecosystem is many times higher than the seed stock in the soil (H a r p e r 1977, G r i m e 1979).

The relationship between the vegetation and the seed bank in the particular old fields varies in the course of succession; what does not change is only the presence in the soil of seeds of all the species recorded in the phytocoenosis, and their numerical dominance in the seed bank as a whole. The richest floristic composition of the seed bank is found in the youngest old field, whereafter it grows poorer and poorer as the succession progresses, but the percentage of the plant community component species represented in the floristic composition of the seed bank fluctuates over a comparatively narrow range: from 58.9% to 67.0%, without any tendency towards directional changes. But subject to directional changes is the contribution of the species group considered to the total number of seeds in the bank, gradually diminishing with each subsequent succession phase.

The seed bank floristic composition reflects the species composition of the vegetation of both the earlier succession phases and earlier developmental stages of the plant community, and it also indicates the direction of further changes in the

phytocoenosis (K a r p o v 1969, H a r p e r 1977, T e m p l e t o n and L ev i n 1979). As in other succession series, in the old fields studied field-weed seeds continued to be present in the bank for a relatively long time, whereas the seeds of species characteristic of later successional phases, including some trees, appeared comparatively late (cf. L i v i n g s t o n e and A 11 e s s i o 1968, A r c h ib o l d and H u m e 1983). The very low proportion of accidental species can be attributed to the floristic poverty of the ecosystems surrounding the old fields.

The vertical distribution of seeds in the soils appears to be similar in all the old fields: most of the seeds concentrate immediately beneath the soil surface, as they do in many other ecosystem types (C h i p p i n d a l e and M i l t o n 1934, M a j o r and P y o t t 1966, S y m o n i d e s 1978, Y a d a w and T r i p a t h i 1982). In the course of succession the percentage of seed accumulated in deeper soil layers diminishes, probably due to an impeded seed transport into the soil with the rainfall which is held back by mosses and lichens. The uneven horizontal seed distribution is the result of both the unequal chance to penetrate into the soil of seeds in different parts of a field, and a clumped distribution of the plants that have produced the seeds.

Experiments have demonstrated that out of the immense number of seeds accumulated in the surface soil layer of the particular old field several per cent, at the most, germinate each year. Under natural conditions the germinating fraction would probably be even smaller. This conclusion seems to be justified by the data reported by K r o p a č (1966), Barallis (1968, quoted after H a r p e r 1977), N a y l o r (1972) and many other authors, which indicate that in different ecosystems as little as 1-4% seeds germinate. The remainder of the seeds die or remain germinable for many years, depending on the biological properties of the plants, and properties of the soils (C h a p n e s s and M o r r i s 1948, K n a p p 1967, R o b e r t s 1970, R o b e r t s 1972, W e n t 1973, P e m a d a s a and L o v e l l 1974).

Experimental studies have also demonstrated that primarily seeds with a thin soil layer over them have the chance to germinate. It appears that the seeds of only a few species, like, e.g., *C. canescens* or *S. morisonii*, adapted to living on a mobile substrate, can germinate in a deeper layer.

To sum up, the studies have confirmed the truth of three of the four hypotheses formulated in the introduction, the verification of which was the main objective of the studies presented in the paper. In the course of a regenerative succession of a Peucedano-Pinetum forest there occurs a significant decrease in the number of species in the floristic composition of the seed bank, in the size of the latter, as well as in the seasonal variability of both of them. But no decrease was found in the proportion of species making up the phytocoenoses in the consecutive succession phases – either in respect of the presence in the seed bank composition of seeds of particular species, or in respect of their percentage. It may, however, be assumed that the development of a shrub layer in the course of further vegetation changes, and the retreat of light-demanding species (*C. canescens*, *P. piliferum*, *S. morisonii*) from the plant communities will bring about further significant qualitative and quantitative changes in the seed bank.

It is difficult to unequivocally answer the question asked in the introduction as to whether there is some correlation between the vegetation dynamics in the course of ecosystem succession and the dynamics of the seed bank. For some correlation may be indicated by the permanent presence in the seed bank of the set of species that make up the phytocoenoses and which do change in the consecutive phases, and by the gradually falling rate of changes in both the vegetation and seed bank. On the other hand, however, the response of the seed bank to changes taking place in the plant community is not immediate: proof of this is the presence in the seed bank of the seeds of a numerous group of species not present in the phytocoenosis any more. Likewise, there is some delay in the response of the species that enrich plant communities in the course of succession usually become components of the seed population in the soil at a much earlier stage.

ACKNOWLEDGMENTS: I wish to express my cordial thanks to A. Namura-Ochalska, M.Sc., B. Ginko, M.Sc., J. Rychlik, M.Sc. and Mrs. E. Cendrowska for help with the arduous laboratory work, and to Dr. M. Peplińska for allowing me access to the seed collections of the Botanical Garden and to guides and atlases which made easier the identification of seeds and seedlings.

5. SUMMARY

The present study is part of comprehensive investigations into the dynamics of phytocoenoses, plant populations and biotope properties in the course of a secondary ecosystem succession in old fields. The aim of it was to analyse the: (1) size, species structure and spatial structure of the seed bank in the soils of unevenaged old fields, (2) relationship between the seed rain and the seed bank in the course of ecosystem succession, (3) effect of the vegetation cover of the particular old fields on the number of seeds in the seed bank, and (4) germinability of the seed accumulated in the surface soil layer, in deep and shallow seeding.

The studies were carried out in the years 1980 - 1982 at the edge of the Białowieża Primaeval Forest, within its 16th-century boundaries. In the first study year the old fields, aged 6, 10, 16 and 26 years, represented according to F a l i ń s k i (1980), succession phases 3, 4, 5 and 6 of a Peucedano-Pinetum forest. In the paper they have been designated – respectively – with the figures I to IV. A description of the vegetation and soils can be found in the first paper of the series presented (S y m o n i d e s 1985).

The most important results from the studies can be presented in the following way:

(1) The seed stock in the surface soil layers shrinks in the course of ecosystem succession; the amplitude also decreases of seasonal variation in the number of seeds in the bank (Fig. 3).

(2) Regardless of the old-field age, the number of seeds in the soil is considerably lower than the number of seeds falling down onto the soil surface; the seed rain to seed bank ratio significantly increases with the consecutive succession phases (Table 1).

(3) Uncovering the soil surface in experimental plots resulted in a growth in number of the seeds in the bank already in the following year, the older the old field, the more marked the growth (Fig. 4); but the differences between the old fields continued to be significant, even after two years' weeding (Table 2).

(4) The number of species represented by seeds in the bank clearly diminishes in the course of succession, being, however, always higher than in the plant community. Throughout the study period the floristic composition of the seed bank contained the set of species recorded above the soil surface (Tables 3-6). Their seeds dominated numerically over the seeds of the remaining species (Fig. 5).

(5) The list of species dominant in the seed bank changes slightly with the consecutive succession phases, and it does not fully match the list of species dominant in the seed rain (Fig. 6).

(6) The type of vertical and horizontal spatial structure of the seed bank is similar in all the old fields compared. In the course of succession there occurs a slight increase in the percentage of seeds in the surface soil layer (from 0.5 to 2.5 cm), and a decrease in density of the seeds in the zones of aggregations and thinnings (Figs. 7, 8).

(7) The per cent germination of the seeds accumulated in the soils is very low, regardless of the old-field age, being similar in the analogous seasons. A higher percentage of seeds germinate in autumn than in spring, and in shallow seeding than in deep seeding (Table 7).

The results obtained from the studies suggest that the decrease in number of the seeds in the bank, and a fall of the rate of successional changes in the vegetation in the consecutive phases are mainly caused by an increased percentage of mosses (especially *Polytrichum piliferum*) and lichens (especially those of the genus *Cladonia*) in the community composition. Their cushions, tightly covering the soil surface, make difficult both the recruitment of seeds to the bank and their germination.

6. POLISH SUMMARY

Praca jest częścią szerszych studiów poświęconych dynamice fitocenoz, populacji roślinnych oraz właściwości biotopu w toku wtórnej sukcesji ekosystemów na gruntach porolnych. Jej celem była analiza: 1) liczebności, struktury gatunkowej i struktury przestrzennej banku nasion w glebach różnowiekowych ugorów, 2) związków między deszczem nasion a bankiem nasion w toku sukcesji ekosystemów, 3) wpływu pokrywy roślinnej poszczególnych ugorów na liczebność banku nasion oraz 4) zdolności kiełkowania nasion zalegających w powierzchniowej warstwie gleby, w warunkach płytkiego i głębokiego siewu.

Badania przeprowadzono w latach 1980–1982 na skraju Puszczy Białowieskiej, w jej historycznych granicach z XVI w. Ugory w wieku 6, 10, 16 i 26 lat w pierwszym roku badań reprezentują według F a l i ń s k i e g o (1980) trzecią, czwartą, piątą i szóstą fazę sukcesji boru *Peucedano-Pinetum*. W pracy ponumerowano je cyframi – odpowiednio – od I do IV. Charakterystykę roślinności i gleb podano w pierwszej pracy prezentowanego cyklu (S y m o n i d e s 1985).

Najistotniejsze wyniki badań można ująć następująco:

1. Zapas nasion w powierzchniowych warstwach gleby kurczy się w toku sukcesji ekosystemów; zmniejsza się także amplituda sezonowych wahań liczebności banku nasion (rys. 3).

2. Niezależnie od wieku ugorów liczba nasion w glebie jest znacznie niższa od liczby nasion osypujących się na powierzchnię gleby; stosunek deszczu nasion do banku nasion istotnie wzrasta w kolejnych fazach sukcesji (tab. 1).

3. Odsłonięcie powierzchni gleby na poletkach eksperymentalnych spowodowało znaczny wzrost liczebności banku nasion już w następnym roku i to tym wyraźniejszy, im starszy był ugór (rys. 4); różnice pomiędzy ugorami pozostały jednak nadal istotne, nawet po 2 latach zabiegów pielenia (tab. 2).

4. Liczba gatunków reprezentowanych przez nasiona w banku wyraźnie maleje w toku sukcesji, zawsze jednak jest wyższa niż w zbiorowisku roślinnym. W całym okresie objętym badaniami na liście florystycznej banku nasion znajduje się komplet gatunków zarejestrowanych nad powierzchnią gleby (tab. 3-6). Ich nasiona przeważają liczebnie nad nasionami pozostałych gatunków (rys. 5).

5. Lista gatunków dominujących w banku nasion zmienia się nieznacznie w kolejnych fazach sukcesji, przy czym nie jest ona całkowicie zgodna z listą gatunków dominujących w deszczu nasion (rys. 6).

6. Typ pionowej i poziomej struktury przestrzennej banku nasion jest podobny na porównywanych ugorach. W toku sukcesji wzrasta nieco udział nasion w powierzchniowej warstwie gleby (od 0.5 do 2.5 cm) oraz maleje zagęszczenie nasion w strefach skupień i rozrzedzeń (rys. 7, 8).

7. Procent kiełkowania nasion zalegających w glebach jest bardzo niski, niezależnie od wieku ugoru, i podobny w analogicznych porach roku. Nasiona kiełkują w wyższym procencie jesienią niż wiosną i w warunkach płytszego niż głębszego siewu (tab. 7).

Wyniki badań sugerują, że spadek liczebności banku nasion oraz spadek tempa sukcesyjnych przemian roślinności w kolejnych fazach są spowodowane przede wszystkim wzrastającym udziałem mchów (zwłaszcza *Polytrichum piliferum*) i porostów (zwłaszcza z rodzaju *Cladonia*) w składzie zbiorowisk. Ich poduchy, szczelnie pokrywające powierzchnię gleby, utrudniają zarówno dopływ nasion do banku, jak też ich kiełkowanie.

7. REFERENCES

- 1. A r c h i b o l d O. W., H u m e L. 1983 A preliminary survey of seed input into fallow fields in Saskatchewan (Canada) Can. J. Bot. 61: 1216–1221.
 - 2. Beijerinck W. 1947 Zadenatlas der Nederlandsche flora H. Veenman and Zonen, Wageningen, 316 pp.
 - 3. Bertsch K. 1941 Früchte und Samen. Ein Bestimmungsbuch zur Pflanzenkunde der vorgeschichtlichen Zeit Verlag Ferdinand Enke, Stuttgart, 247 pp.
- 4. Brenchley W. E., Warington K. 1930 The weed seed population of arable soil.
 II. Influence of crop, soil, and methods of cultivation upon the relative abundance of viable seeds J. Ecol. 21: 103-127.
 - 5. Brenchley W. E., Warington K. 1945 The influence of periodic fallowing on the prevalence of viable weed seeds in arable soil Ann. appl. Biol. 32: 285–296.
 - 6. Brouwer W., Stählin A. 1955 Handbuch der Samenkunde für Landwirtschafts, Gartenbau und Forstwirtschaft – DLG – Verglass – GMBH, Frankfurt, 655 pp.
 - 7. C h a p n e s s S.S., M o r r i s K. 1948 The population of buried viable weed seeds in relation to contrasting pasture and soil types J. Ecol. 36: 149–173.
 - 8. Chippindale H. G., Milton W. E. J. 1934 On the viable seeds present in the soil beneath pastures J. Ecol. 22: 508–531.
 - F a l i ń s k a K. 1981 Eksperymentalne badania biologii populacji wieloletnich roślin zielnych [Experimental studies of perennial plant populations] – Wiad. bot. 25: 209-230.
- F a l i ń s k i J. B. 1980 Vegetation dynamics and sex structure of the populations of pioneer dioecious woody plants - Vegetatio, 43: 23-38.
- 11. Frond-Williams R.J., Dvennan D.S.H., Chancellor R.J. 1983 Influence of cultivation regime upon buried weed seeds in arable cropping systems – J. appl. Ecol. 20: 187–198.
- G ę b c z y ń s k a Z. 1976 Food habits of the bank vole and phenological phases of plants in an oak hornbeam forest – Acta theriol. 21: 223-236.
- G r i m e J. P. 1979 Plant strategies and vegetation processes John Willey and Sons, Chichester – New York – Brisbane – Toronto, 222 pp.
- 14. Häfliger E., Brun-Hool J. 1971 Weed communities of Europe CIBA GEIGY Limited, Basle, Switzerland.
- H a r p e r J. L. 1977 Population biology of plants Academic Press, London New York San Francisco, 892 pp.
- Karpov V. G., 1969 Éksperimentalnaja fitosociologija tiemnochvojnoj tajgi Izd. Nauka, Leningrad, 230 pp.
- K n a p p R. 1967 Experimentelle Soziologie und gegenseitige Beeinflussung der Pflanzen Eugen Ulmar, Stuttgart, 266 pp.
- 18. Kocimowski K., Kwiatek J. 1976 Wykresy i mapy statystyczne [Statistical maps and diagrams] GUS, Warszawa, 155 pp.
- K o n i a k S., E v e r e t t R. L. 1982 Seed reserves in soils of successional stages in pinyon (Pinus monophylla) woodlands - Am. midl. Nat. 108: 295-303.
- 20. Kropač Z. 1966 Estimation of weed seeds in arable soil Pedobiologia, 6: 105-128.
- Leguizamon E. S., Cruz P. A., Guiamet J. J., Casano L. M. 1981 Weed seed bank determination in Pujato District (Santa Fe Province, Argentina) soils – Ecologia (B. Aires), 0(6): 23 -26.

- 22. L i p p e r t R. D., H o p k i n s H. H. 1950 Study of viable seeds in various habitats in mixed prairies Trans. Kansas Acad. Sci. 53: 355–364.
- 23. Livingstone R. B., Allessio M. L. 1968 Buried viable seed in successional field and forest stands, Harvard Forest Mass. Bull. Torrey bot. Club, 95: 58-69.
- 24. M a j o r J., P y o t t W. T. 1966 Buried viable seeds in California bunchgrass sites and their bearing on the definition of a flora Vegetatio, 13: 253-282.
- 25. Martin A. C., Barkley W. D. 1961 Seed identification manual University of California Press, Berkeley Los Angeles, 221 pp.
- 26. N a y l o r R. E. L. 1972 Aspects of the population dynamics of the weed Alopecurus myosuroides Huds. in winter cereal crops J. appl. Ecol. 9: 127–139.
- 27. Numata M., Hayashi K., Komura T., Oki K. 1964 Ecological studies on the buried-seed population in the soil as related to plant succession. 1. Jap. J. Ecol. 14: 207–215.
- 28. Olmsted N. W., Curtis J. D. 1947 Seeds of the forest floor Ecology, 28: 49-52.
- 29. Pavone L. V., Reader R. J. 1982 The dynamics of seed bank size and seed state of *Medicago* lupulina J. Ecol. 70: 537 548.
- P e m a d a s a M. A., L o v e 11 P. H. 1974 Factors affecting the distribution of annuals in the dune system at Aberffraw, Anglesey – J. Ecol. 62: 379-402.
- Petrov V. V. 1977 O zapase žiznesposobnych semjan v vierchnom sloe počvy pod pologom chwojnogo i melkolistvennogo lesa – Vestn. moskov. Univ., Sek. Biol. 4: 43-56.
- 32. Petrov V. V., Belaeva I. E. 1981 State of plant seeds in soil under the forest canopy -Lesovedenie, 5: 44-49.
- 33. P i r o ż n i k o w E. 1983 Seed bank in the soil of stabilized ecosystem of a deciduous forest (Tilio-Carpinetum) in the Białowieża National Park – Ekol. pol. 31: 145–172.
- 34. R a b i n o w i t z D. 1981 Buried viable seeds in a North American tall-grass prairie: the resemblance of their abundance and composition to dispersing seeds Oikos, 36: 191–195.
- 35. R a b i n o w i t z D., R a p p J.K. 1980 Seed rain in a North American tall-grass prairie J. appl. Ecol. 17: 175 184.
- R a b o t n o v T. A. 1954 Cycle vitale des plantes herbacées vivaces dans les cénoses naturelles -Essais Bot. Acad. Sci. URSS, 2: 137-158.
- 37. R a b o t n o v T. A. 1956 Nekotorye dannye o soderžanii semjan v poćve lugovych soobśćestv (In: Akademiku V. N. Sukačevu k 75 letju so dnja roždenija, Ed. V. B. Sočava) – Akad. Nauk SSSR, Moskva – Leningrad, 481–499.
- R a b o t n o v T. A. 1960 Metody opredelenija vozrasta i dlitelnosti žizni u travjanistych rastenij Polev. Geobot. 2: 249 – 262.
- R o b e r t s E. H. 1972 Dormancy: a factor affecting seed survival in the soil (In: Viability of seeds, Ed. E. H. Roberts) – Chapman and Hall, London, 321–359.
- 40. R o b e r t s H. A. 1970 Viable weed seeds in cultivated soils Rep. natn. Veg. Res. Stn (1969): 25 38.
- R y s i n L. P., R y s i n a G. P. 1965 Počvennyj zapas semjan travjanistych rastenij v lesu i faktory vlijajuščie na ich prostranenie (In: Lesa Podmoskovja, Ed. V. N. Sukačev) Izd. Nauka, Moskva, 5 28.
- 42. S y m o n i d e s E. 1978 Numbers, distribution and specific composition of diaspores in the soils of the plant association Spergulo-Corynephoretum Ekol. pol. 26: 111-122.
- 43. S y m o n i d e s E. 1979 The structure and population dynamics of psammophytes on inland dunes.
 I. Populations of initial stages Ekol. pol. 27: 3-47.
- 44. S y m o n i d e s E. 1985 Floristic richness, diversity, dominance and species evenness in old-field successional ecosystems - Ekol. pol. 33: 61-79.
- 45. S y m o n i d e s E., B o r o w i e c k a M. 1985 Plant biomass structure in old-field successional ecosystems – Ekol. pol. 33: 81-102.
- 46. T e m p l e t o n A. R., L e v i n D. A. 1979 Evolutionary consequences of seed pools Am. Nat. 114: 232-249.

- 47. Thompson K., Grime J. P. 1979 Seasonal variation in the seed banks of herbaceous species in ten contrasting habitats J. Ecol. 67: 893–921.
- 48. W e n t F. W. 1973 Competition among plants Proc. Natn. Acad. Sci., U.S.A. 70: 585-590.
- 49. Y a d a w A.S., T r i p a t h i R.S. 1982 A study on seed population dynamics of 3 weedy species of Eupatorium – Weed Res. 22: 69-76.
- Z a r z y c k i K. 1964 Biological and ecological studies in Carpathian beechwood Bull. Acad. pol. Sci. Cl. II, Sér. Sci. biol. 12: 15–21.

RECONSTRUCTION OF THE OLD RANGE AND THE PRESENT-DAY BOUNDARY OF A POTENTILLO ALBAE-QUERCETUM (LIBB.) 1933 PHYLOCOENOSIS IN THE BIALOWIEZA PRIMAEVAL FOREST LANDSCAPE

> ABSTEACT An analysis has been corrected on so the provinges and spent boundaries between decisions forces communities of the Penetralic albase Querrenny, and Thio-Corporation types, and the old pange that been restorationed efficiency and the selected one wood in the Bislowicza Primacyal Forces. It has been dimensionless also the encronchment of Carpina between undergrowth causes therape and has primarily a the previous to retract, which leads on to the decline of the one-wood compositions of general alter because between to retract, which leads on to the whole area. This process may be the same of the disappearance of one-wood sites in nombcastern Poland.

> KEY/WORDS: Potentillo albaco Granarano, Bischore boundaries, spittal continuum of

1. INTRODUCTION

In north-eastern Poland, small-area Fraemilio albae Quercetum communities occupy medium-rich, relatively dry habitats usually on table-like tops and southern alopes of moraine and kame hills. In the Bialowieża Primaeval Forest, the total area of onk woods shrinks meessantly (F a 1 i n s k i 1968, 1977) but the causes have not so har been established of the decrease in number of sites and biochore area, as well as of the relatively into stehlarty of the oak woods. These phenomena can be explained in different ways, decreasing on the accepted concept of their origin.

According to P a c r a k a l (1930) and F a l i to s k 1 (1968, 1977), Bialowicza Forest oak woods are entered classes communities representing relics of a warmer climatic period, whereas directional changes in the dominance structure and species